

INSPIRATION Innovative Training Network Marie Skłodowska-Curie Actions



Secondment Report

INSPIRATION Innovative Training Network

Author: Izabela Bujak¹ Early Stage Researcher 3 Work Package 2

Host organization: The University of Liège² Belgium



¹Helmholtz-Centre for Environmental Research – UFZ, Theodor-Lieser Straße 4, 06120 Halle, Germany

²The University of Liège, GEO³ - Hydrogeology and Environmental Geology, Liège, Wallonia, Belgium

Acknowledgment

Special thanks to Prof. Serge Brouyère, Dr. Philippe Orban, and Olha Nikolenko, for their invaluable help.

This report has been prepared within the INSPIRATION (Managing soil and groundwater impacts from agriculture for sustainable intensification) Marie Skłodowska-Curie Innovative Training Network (Grant agreement no. 675120).



2019



INSPIRATION

Innovative Training Network

Marie Skłodowska-Curie Actions



Table of Contents

1.	Intro	oduction	3
2.	Field	d site and sampling design	3
		d training	
		Precipitation monitoring	
		Surface water monitoring	
4.	Sum	imary	9
5.	Refe	erences	9



Monitoring of N dynamics in agricultural catchments

Liège, Belgium





1. Introduction

General information:

- Start date: 8th of May 2017
- Accomplished: 28th of January 2019
- Total length (months): 3 months
- Host organization: The University of Liège, Belgium
- Topic of the secondment: Monitoring of N dynamics in agricultural catchments using stable isotope techniques.
- Topic of the PhD project: Integrative isotope techniques for quantifying nutrient fate and transport across agricultural landscapes.

The main objectives of the secondments were:

- designing the monitoring strategy for the selected study site
- performing one year monitoring programme in the selected study site including precipitation and surface water samples collection

This report summarizes the main activities performed during the secondment, including the design of monitoring strategy (chapter 2), precipitation monitoring (chapter 3.1), and surface water monitoring (chapter 3.2).

2. Field site and sampling design

The Geer River catchment has been selected as a field site for this study. The Geer River is 65km long, it is located in eastern Belgium and flows through three regions and two countries (Belgium, Netherlands). The catchment extends over 474 km² and it is mostly dominated by agriculture (65%), pasture (15%), urban (13%) and forests (7%) (Fig.1) (Hakoun et al. 2017).

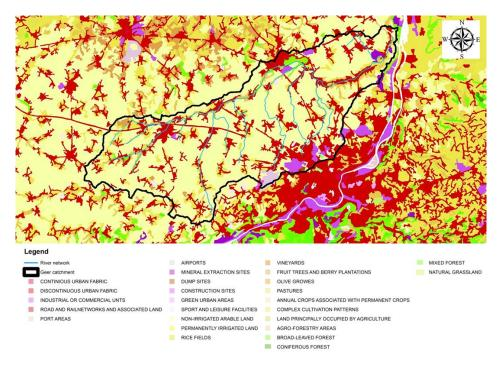


Fig.1. Land use in Geer catchment (EEA, Copenhagen, 2014)



Monitoring of N dynamics in agricultural catchments



Liège, Belgium

The Geer River provides the water to the Liège and surroundings, where around 600 000 people live and the water consumption is about 30 million m3 per year (Brouyere et al. 2004). The topography is relatively flat, the altitude ranges between 80 m and 206 m (Batlle Aguilar et al. 2007).

The water quality of the Geer River is considered poor due to the excessive amounts of phosphates and nitrogen, which are still lower than the drinking water limit of 50 mg/L (Batlle Aguilar et al. 2007). In the 70s of the 20th century, the Geer River was declared 'dead' due to law biodiversity. Since that time, several restoration projects have run in order to improve the water quality, which is still far from the European standards (AQUADRA 2013).

With the help of The University of Liege monitoring strategy was designed for the Geer River catchment. Figure 2 shows the locations selected for precipitation and surface water monitoring.

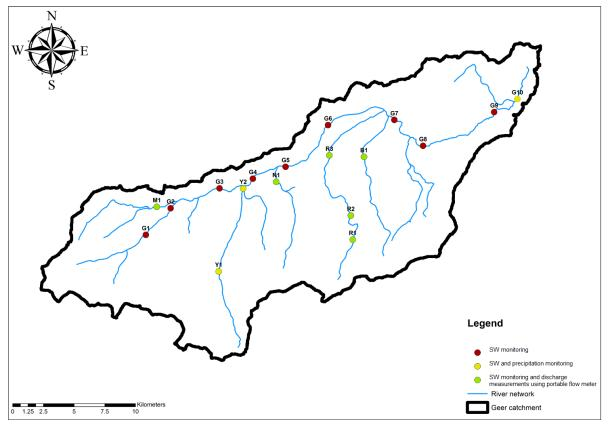


Figure 2 Monitored sampling locations in the Geer River catchment



Monitoring of N dynamics in agricultural catchments



Liège, Belgium



Figure 3 Agricultural landscapes in the Geer River catchment

3. Field training

3.1. Precipitation monitoring

Major goals: Quantitative and qualitative precipitation monitoring. Determination of nitrate sources in the study catchment and their isotopic composition.

Main activities:

- selection of proper locations for precipitation monitoring
- assembly and disassembly of the rain gauges
- maintenance of the rain gauges
- usage and maintenance of data loggers for quantitative precipitation monitoring
- contact with owners of the properties on which the rain gauges were assembled

Instrumentation of the rain gauges:

- precipitation collectors (tube-dip-in-water collector type)
- data loggers (temperature, relative humidity, rain amount)
- rain collectors with tipping buckets (for the measurement of rain amount)
- solar radiation shield

Measured parameters:

- in-field measurements: rain amount, air temperature, relative humidity
- laboratory analysis of precipitation samples: stable isotopes of nitrate and water (δ^{15} N/NO₃⁻, δ^{18} O/NO₃⁻, δ^{2} H/H₂O, and δ^{18} O/H₂O), and major ions (depending on the precipitation amount)



Monitoring of N dynamics in agricultural catchments



Liège, Belgium



Figure 4 Precipitation collector



Figure 5 Maintenance of the rain gauges

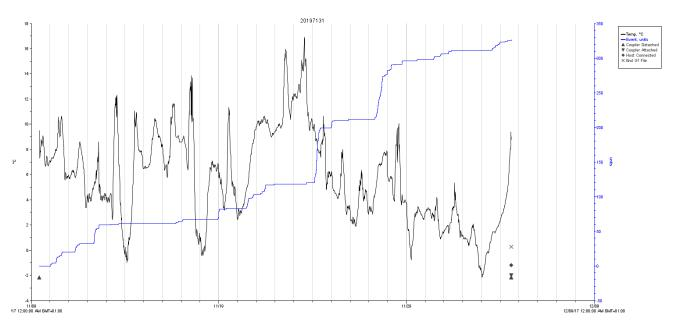


Figure 6 Plot with exemplary data obtained from the rain gauge

HELMHOLTZ CENTRE FOR ENVIRONMENTAL RESEARCH - UFZ

Monitoring of N dynamics in agricultural catchments



Liège, Belgium

3.2. Surface water monitoring

Major goals: Quantitative and qualitative monitoring of surface water. Determination of nitrate sources in the study catchment and their isotopic composition. Main activities:

- selection of proper locations for surface water monitoring
- long term and event-based monitoring
- surface water sample collection (grab samples, snap-shot sampling, in-field filtration)
- river discharge measurements (portable flow meter)
- measurement of basic physicochemical properties of water

Measured parameters:

- in-field measurements: pH, EC, Eh, T, DO, alkalinity
- laboratory analysis of surface water samples:
 - stable isotopes of $\delta^{34}S/SO_4^{2-}$, $\delta^{18}O/SO_4^{2-}$, $\delta^{15}N/NO_3^{-}$, $\delta^{18}O/NO_3^{-}$, $\delta^{2}H/H_2O$, and $\delta^{18}O/H_2O$, $\delta^{15}N/TNb$, $\delta^{15}N/NH_4^{+}$
 - concentrations of DOC, anions (Cl⁻, NO₃⁻, SO₄²⁻, PO₄³⁻), cations (Na⁺, Mg²⁺, Ca²⁺, K⁺, NH₄⁺)



Figure 7 Discharge measurements conducted in close cooperation with The University of Liège



Figure 8 Taking notes (left) and water samples filtering (right) in an agricultural catchment



Monitoring of N dynamics in agricultural catchments



Liège, Belgium



Figure 9 Field site was visited during different seasons and hydrological conditions, e.g. winter (left), drought in 2018 (middle), and autumn (right)



Figure 10 Field equipment: portable flow meter (right), and multi-meter for measurements of basic physicochemical parameters of water (left)



Monitoring of N dynamics in agricultural catchments



Liège, Belgium



Figure 11 One of the minor lessons learned: how to fit all the equipment into one car

4. Summary

Overall, the secondment was a beneficial experience. The secondment was helpful for me to achieve the objectives of my project within the INSPIRATION ITN. I acquired additional meaningful data and relevant field insights on the studied catchment for my PhD research. Moreover, it provided me with new skills and collaborative opportunities.

5. References

AQUADRA (2013): Un project transfrontalier pour le Geer, la Voer, la Berwinneet la Gueule. 4 AFFLUENTS DE LA MEUSE. Aquadra. Rapport final. September 2013.

Batlle Aguilar, Jordi; Orban, Philippe; Dassargues, Alain; Brouyère, Serge (2007): Identification of groundwater quality trends in a chalk aquifer threatened by intensive agriculture in Belgium. In Hydrogeol J 15 (8), pp. 1615–1627. DOI: 10.1007/s10040-007-0204-y.

Brouyere, Serge; Carabin, Guy; Dassargues, Alain (2004): Climate change impacts on groundwater resources. Modelled deficits in a chalky aquifer, Geer basin, Belgium. In Hydrogeology Journal 12 (2). DOI: 10.1007/s10040-003-0293-1.

Hakoun, Vivien; Orban, Philippe; Dassargues, Alain; Brouyère, Serge (2017): Factors controlling spatial and temporal patterns of multiple pesticide compounds in groundwater (Hesbaye chalk aquifer, Belgium). In *Environmental pollution (Barking, Essex : 1987)* 223, pp. 185–199. DOI: 10.1016/j.envpol.2017.01.012.

