









EFFECT OF VARYING CALIBRATION SCENARIOS ON THE PERFORMANCE OF A HYDRODYNAMIC SEWER MODEL

Franz Tscheikner-Gratl

Peter Zeisl, Carolina Kinzel, Johannes Leimgruber, Thomas Ertl, Wolfgang Rauch, Manfred Kleidorfer

> 5-9 July 2017 Athens, Greece





<u>Case study</u>



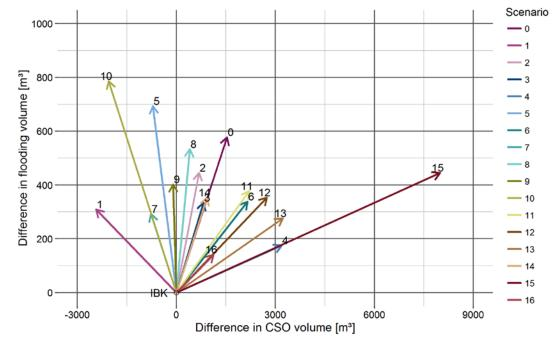


- Case study
- Methodology





- Case study
- Methodology
- <u>Results</u>



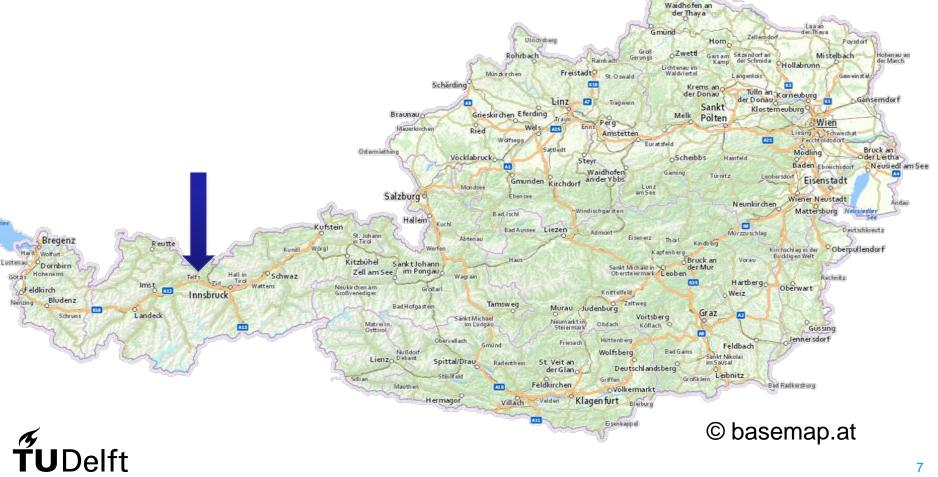


- Case study
- Methodology
- Results
- Conclusion





Case study: Telfs



Litsch au

- Case study: Telfs
 - 15,000 inhabitants
 - alpine climatic conditions
 - 14 km of combined sewers, 67 km of wastewater sewers and 24 km of stormwater sewers.
 - Connected catchment area of 95.31 hectare
 - 3 combined sewer overflows
 - 11 pumping devices
 - Hydrodynamic model (SWMM)

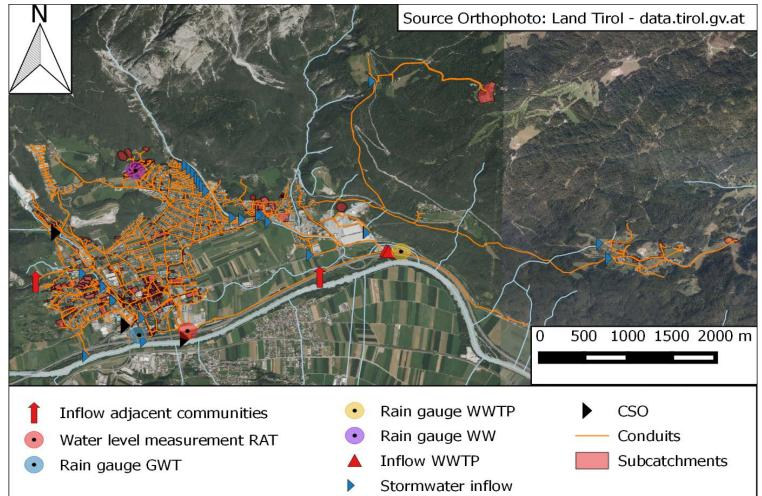


• Case study: Telfs

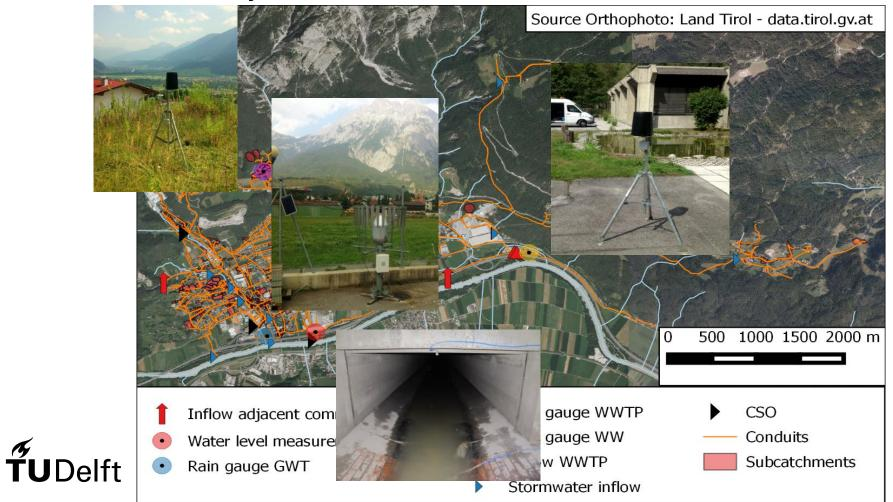


TUDelft

Case study: Telfs



Case study: Telfs



11

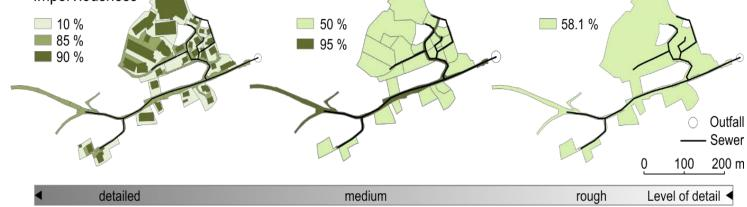
- Why Case study: Telfs
 - Focus on small and medium sized municipalities
 - 68% of inhabitants in Austria live in municipalities <50,000
 - network length per capita is longer
 - Limited resources
 - imperviousness of the drained area is lower
 - pipe diameters are smaller
 - Different pollutant characteristics in surface runoff (Brombach et al. 2005)



Catchment fragmentation analysis

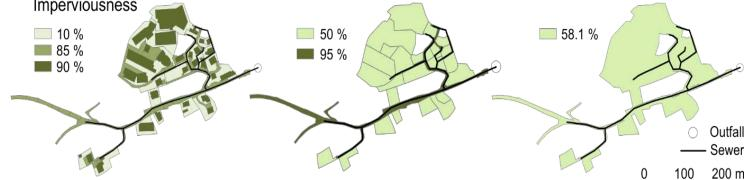


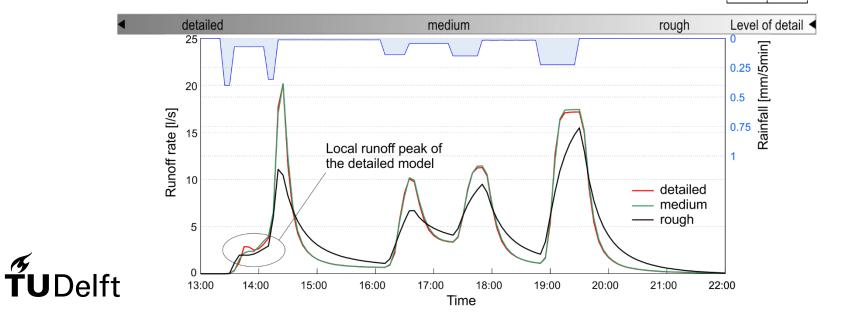
Catchment fragmentation analysis 50 % 58.1 % 85 % 95 % 90 %





Catchment fragmentation analysis
 Imperviousness

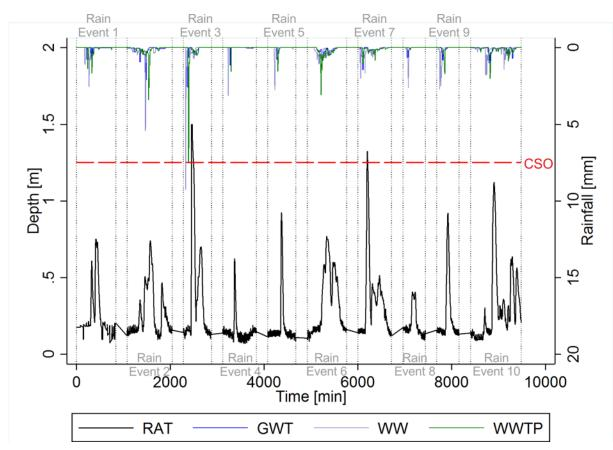




15

Calibration scenarios

- Scenario 01-10: Calibration to one rain event



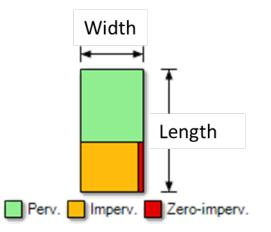


- Calibration scenarios
 - Scenario 01-10: Calibration to one rain event
 - Scenario 00: uncalibrated model
 - Scenario 11: Calibration to the entire rain series
 - Scenario 12, 13 and 14: Calibration to the entire rain series only using data from one rain gauge
 - Scenario 15 and 16: Systematic error in water level measurement of +-30%



Calibration parameters

- Width





– Pipe roughness

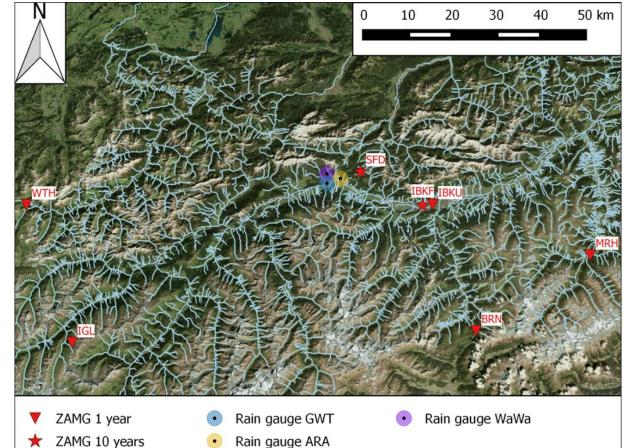


Source: Ballards-Wood et.al. (2010)

F



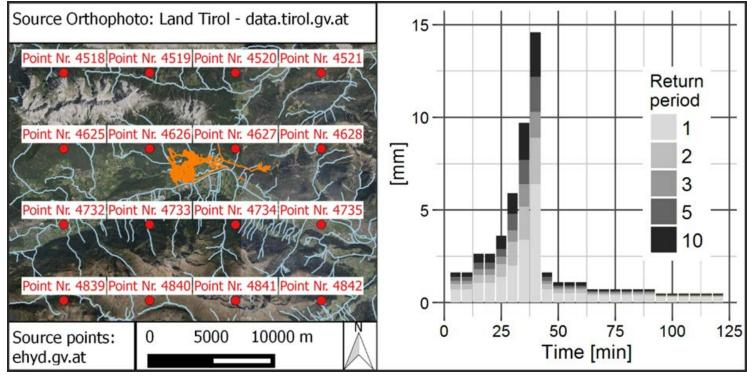
- Different rainfall data
 - own and external rainfall measurements





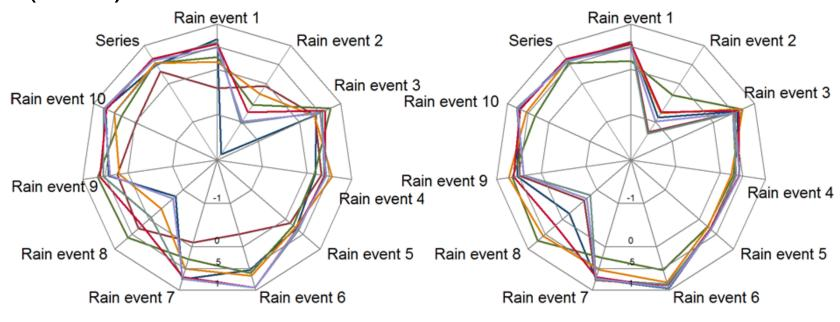
Different rainfall data

design rainfall events



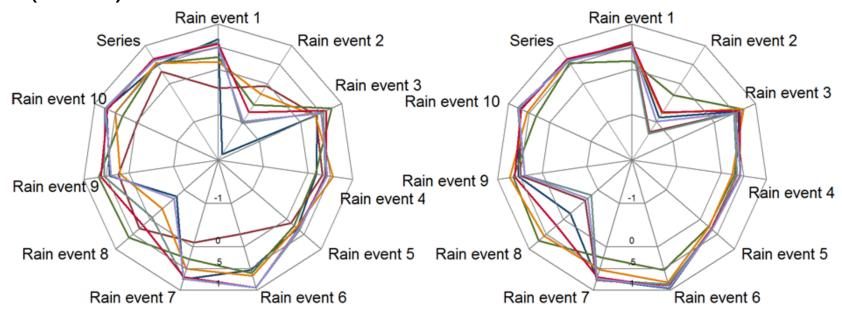
ŤUDelft

 Best performance of model for all rain events (NSE)



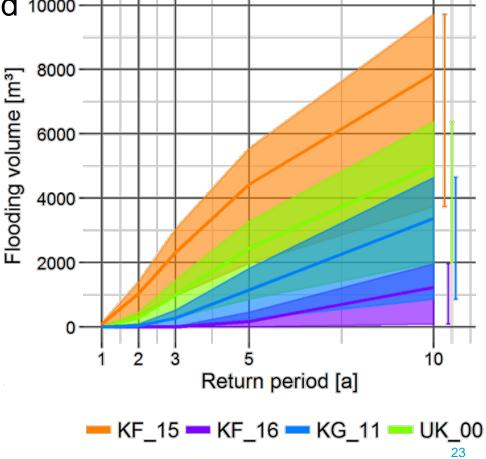
— KR_01— KR_02— KR_03— KR_04 — KR_06— KR_07— KR_08— KR_09 — KR_05— KG_11— UK_00 — KR_10— KG_11— UK_00 **FUDelft**

 Best performance of model for all rain events (NSE)

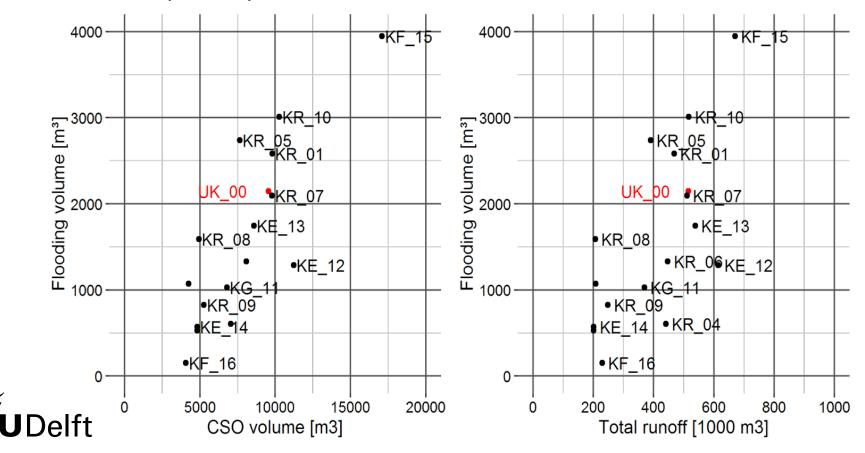


elft

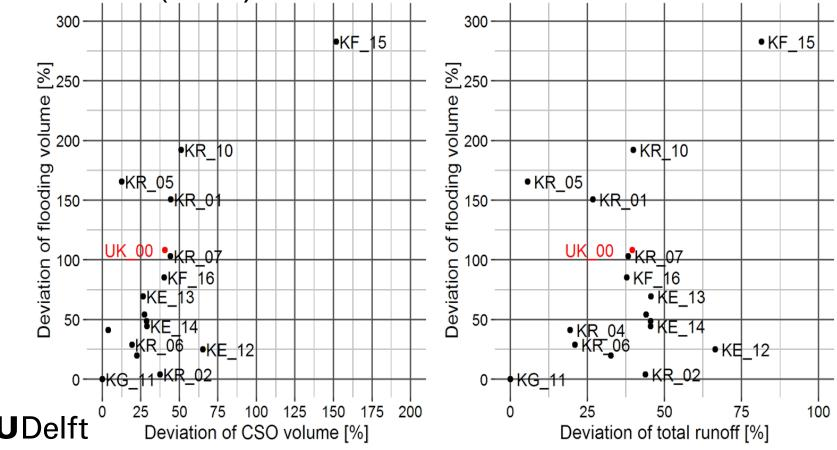
Differences in flooding volume Design rainfall
 Calibrated vs. uncalibrated 10000
 →one return period



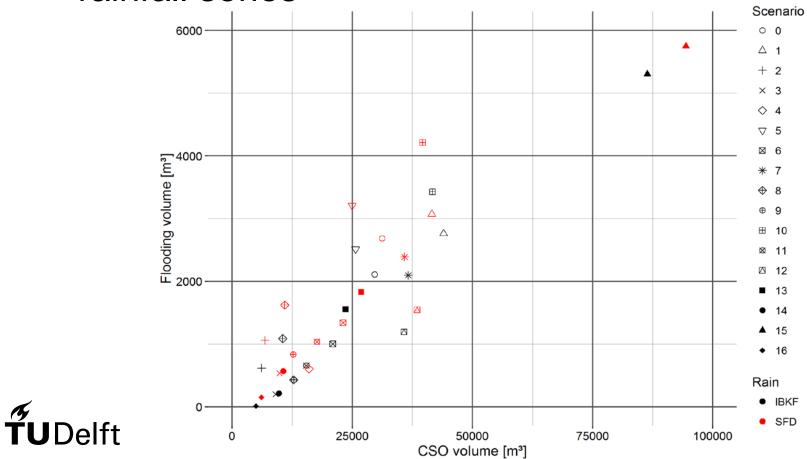
Flooding volume vs. CSO-Volume: 1-year rainfall series (SFD)



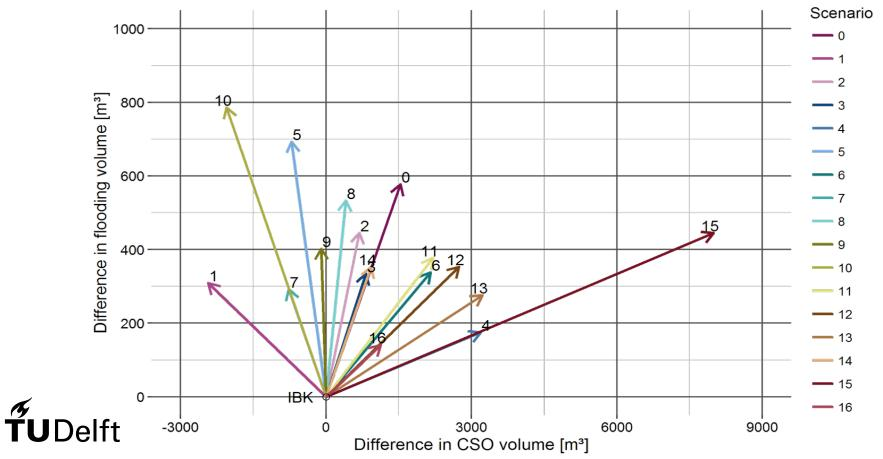
Flooding volume vs. CSO-Volume: 1-year rainfall series (SFD)



 Flooding volume vs. CSO-Volume: 10-years rainfall series



 Flooding volume vs. CSO-Volume: 10-years rainfall series



27

 Usage of a rain series is advantageous in comparison to the usage of single rainfall events



- Usage of a rain series is advantageous in comparison to the usage of single rainfall events
- Spatial distributed rainfall measurement is advisable to minimize the uncertainties stemming from differences in rain intensities and distribution



- Usage of a rain series is advantageous in comparison to the usage of single rainfall events
- Spatial distributed rainfall measurement is advisable to minimize the uncertainties stemming from differences in rain intensities and distribution
- Uncalibrated model tended to overestimate flooding volume → influence on design of sewer systems (return period)



- Usage of a rain series is advantageour isable comparison to the usage of single is adviewents
 Spatial distributed rainfall models ient is advisable to minimize the models ient is stemming from differences in mathematics and distribution
 Uncalibrated in ordered to overestimate flooding of Mid and to overestimate flooding of Mid and to overestimate system of sever system.



Further Information

© IWA Publishing 2016 Water Science & Technology | in press | 2016

Lost in calibration: why people still don't calibrate their models, and why they still should – a case study from urban drainage modelling

Franz Tscheikner-Gratl, Peter Zeisl, Carolina Kinzel, Johannes Leimgruber, Thomas Ertl, Wolfgang Rauch and Manfred Kleidorfer

doi: 10.2166/wst.2016.395

 <u>https://www.bmlfuw.gv.at/service/publikationen/was</u> ser/DATMOD.html



Franz Tscheikner-Gratl is currently employed on the QUICS project which has received funding from the European Union's Seventh Framework Programme for research, technological development and demonstration under grant agreement no. 607000.

ŤUDelft



Further Information *water*



Special Issue

Quantifying Uncertainty in Integrated Catchment Studies

Guest Editors:

Dr. Franz Tscheikner-Gratl Section of Sanitary Engineering, Delft University of Technology, Stevinweg 1, 2628 CN Delft, The Netherlands

f.tscheikner-gratl@tudelft.nl

Dr. Vasilis Bellos

CH2M, Burderop Park, Swindon SN4 0QD, UK

vasilis.bellos@ch2m.com

Deadline for manuscript submissions: 1 October 2017

Message from the Guest Editors

Integrated catchment modelling is defined as the simulation of the linkage between the several sub-models, simulating processes of the water cycle (rural and urban) starting from the meteorological input, until the final recipient. These integrated catchment studies can be used to plan projects, to optimise systems, as well as to evaluate the need of certain measures. However, the stepwise process of abstraction from reality to model representation with its simplifications and idealisations of the real systems comes with the unavoidable occurrence of uncertainties. The definition, recognition and consideration of these uncertainties is, therefore, of the utmost importance for applying such models and for the interpretation of model results, in real world problems.

In this Special Issue we would like to invite research on integrated catchment studies for both quantity and quality modelling, specially focusing on the quantification of the uncertainty. Manuscripts which are coping with the following topics are specifically invited:

-quantification and the propagation of uncertainty at significant temporal and spatial scales in catchments

-approaches for minimising uncertainties in integrated models

- techniques for model reduction of computationally expensive models

-real world case studies on integrated catchment modelling

 -tools, which can be deployed by end users considering all aspects of modelling uncertainty and hence they are able to be used in the context of the decision-making process

ŤUDelft

Thank you for your attention!

-

Delft

Contact:

Franz Tscheikner-Gratl

Delft University of Technology Urban drainage group Sanitary engineering P.O. Box 5048, 2600 GA Delft The Netherlands

F.Tscheikner-Gratl@tudelft.nl